



Up-date, March 2017 Peter Winn





July 2014- Feb 2016

Stage One: Research and Survey

Mar 2016 – Aug 2016

Stage Two: Investigations

Sept 2016 - June 2017

Stage Three: Outcomes

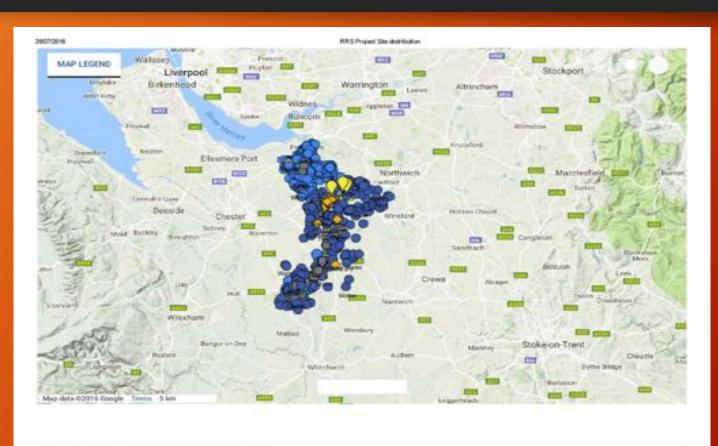
Spin-offs and new projects

Stage One: Research and Survey

• 717 SITES RECORDED BY VOLUNTEERS ACROSS 48 PARISHES USING AN ONLINE REPORTING FORM

• OVER 2.5 GB OF DATA UPLOADED BY VOLUNTEERS TO DROP BOX STORAGE FOR IMAGES AND PHOTOS

Interactive map



Embedded
in the
Sandstone
Ridge Trust
website
Linked to
the Historic
Environment
Record.
Available
via QR code

Stage Two: Investigations

• VOLUNTEERS IDENTIFIED POTENTIAL SITES FOR FURTHER RESEARCH ACROSS THE PROJECT AREA

• 3 SITES IDENTIFIED FOR FURTHER INVESTIGATION:

Urchin's Kitchen

Symmond's Hill Quarry

Bloody Bones Cave

• 9 COUNTRY WALKS DEVISED AND MAPPED BY VOLUNTEERS

The walks

- 1. Frodsham Rock
- 2. Frodsham Quarries
 - 3. Helsby Quarries
- 4. Manley and Delamere Forest
 - 5. The Old Pale
 - 6. Primrosehill Wood
 - 7. Bulkeley Hill Woods
 - 8. Harthill and Rawhead
 - 9. Bickerton Hill

Urchins KitchenMarch 2016

Courtesy The Forestry Commission

- Trench One: against inside of rock shelter
- Trench Two: to find limit of rock shelter and examine geology
- Graffiti Survey and recording
- Examine and record suspected 'celtic head' carving



Recording graffiti





Finds: medieval pottery & clay pipe fragments

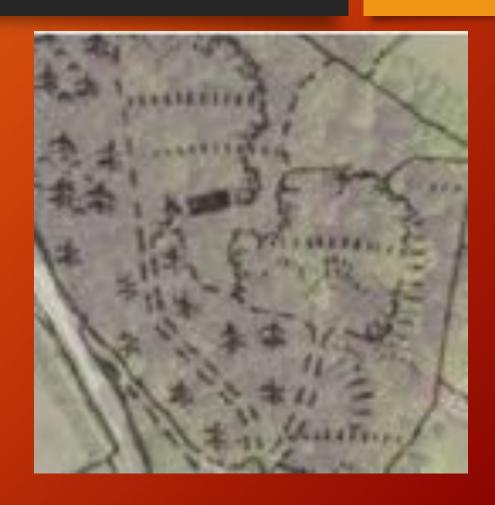




Symmond's Hill Quarry, Manley July 2016

Courtesy the Timpson Family

- Trench One: seeking remains of building below quarried rock face
- Trench Two: potential unmapped well



Excavating below rock-face



'Well' or shaft with finds





Bloody Bones Cave August 2016 Courtesy The Bolesworth Estate




Sand extractor's shovel





Rock carvings





Mystery find



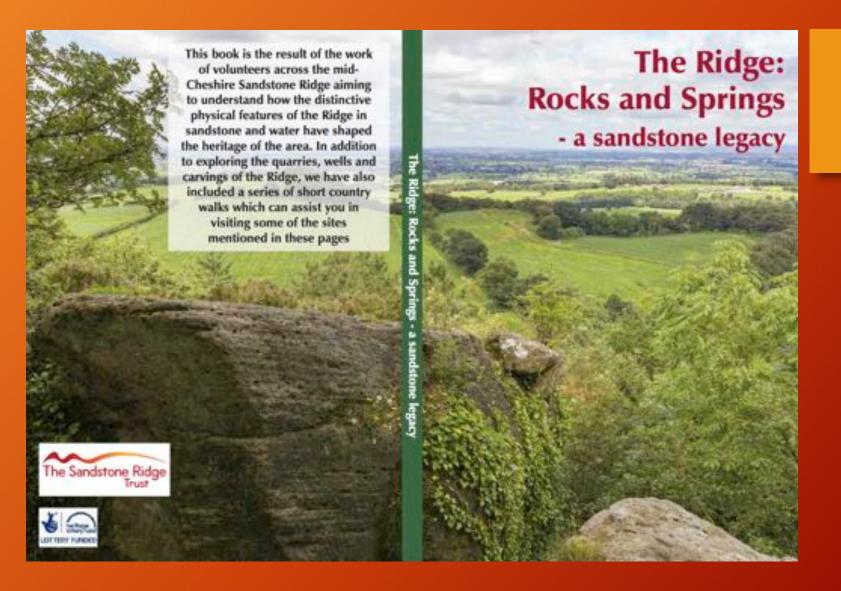
Stage Three: Outcomes

- Reports by Gary Ball March 2017
- The book launch due May 21st

Walks - from May 21st

Road-shows - from May 21st

 On-line: reports, book & walks pdfs, data and interactive map



The book contents

- Preface by Gary Ball
- Introduction to the Ridge
- Quarrying the Ridge stone
 - Shaping the Ridge water
- Leaving a mark rock art and graffiti
 - Walks

Final volunteer help requested

- Book distribution
- Weeding the photo dropbox for archive
 - Checking interactive data on web-site
- Creating Display Board for road shows
 - Offers to give talks
 - Offers to lead walks
- Evaluation materials: letters, photographs, questionnaire

Spin-offs and new projects

Unfunded

 Articles for website and journals expanding on topics in the book

 Data-base of boundary stones, stiles and other stone features – desk research and field walks

 Further graffiti hunts and associated genealogical and historical research

James Hoose and others' graffiti panel at Frodsham



Funded

Caves project

(this will require substantial funding but can be preceded by unfunded desk-research and field walks)

- Symmond's Hill Quarry
- Merrick's Hill 'well' and copper mining on the Ridge
- Whistlebitch Well and other healing wells on the Ridge

Possible cave project

 Nine interesting cave sites have been identified during the Ridge: Rocks and Springs project from Frodsham to Bickerton. There may be many more.

 There is potential for both pre-historic and recent historical archaeology as well as ecological study

We will need...

- Health and safety expertise
- Participation of landowners
- Ecological expertise and volunteers
- 3-d Mapping and photographic expertise and volunteers
 - Archaeological expertise and volunteers
- Volunteers to undertake library and public records research
 - Academic and popular writing skills
 - And Funding!!!

Please volunteer!!!

• We need volunteers to *lead* as well as to *join* these projects.

• If you would like to *initiate* other projects please let us know.